

## PUBLIC NOTICE SALE OF TAX FORECLOSED REAL PROPERTY

On June 10, 2019 at 10am in the Senator Hearing Room located at 555 Court St NE, Salem, OR Marion County will be selling at public auction the following described real property pursuant to an Order of the Board of Commissioners for Marion County, made and entered on April 24, 2019. All real property is sold **AS IS and without warranty as to title, zoning suitability for any purpose, environmental condition, wetland designation, easements, or any other condition and will be conveyed by quitclaim deed.** 

Public Auction – June 10, 2019, 10:00 a.m. (Registration begins at 9:00 am)

Click on the **Property ID#** link to view the property online at the Marion County Assessor's Office Property Records webpage:

Property ID #	Acreage	Property Description/Address	Real Market Value 2019
<u>R55458</u> 092E18BC02600 <u>Photos</u>	.09 acres	<b>21845 Ferry Rd SE, Stayton</b> Vacant lot in residential neighborhood <b>Zoned CR:</b> Commercial Retail	RMV: \$75,050 Min Bid: \$51,040
<u>R15557</u> 061W03CC03601 <u>Photos</u>	.16 acres	<b>750 N Pershing St, Mt. Angel</b> Is single family home in Mt. Angel <b>Zoned RM:</b> Multi-Family Residential	RMV: \$175,850 Min Bid: \$131,890
R87742 073W15DA03900 Photos	.45 acres	<b>280 Pine St NE, Salem</b> Former Texaco Gas station & Car Wash <b>IC:</b> Industrial Commercial	RMV: \$368,220 Min Bid: \$276,165
R87743 073W15DA04000 Photos	.149 acres	<b>2255 Commercial St NE, Salem</b> Former Texaco Mini Mart <b>IC:</b> Industrial Commercial	RMV: \$246,060 Min Bid: \$184,545
R13425 051W17BA01000 Photos	.43 acres	<b>1288 E Lincoln St, Woodburn</b> Vacant lot in residential neighborhood <b>RS:</b> Single Family Residential	RMV: \$96,000 Min Bid: \$72,000
R64328 093E11BB00900 Photos	.24 acres	Lot 3 Blk 1 of Wildwood Subdivision Vacant lot off North Fork Rd. AR: Acreage Residential	RMV: \$14,280 Min Bid: \$10,710
R64339 093E11BB00300 Photos	.45 acres	Lot 3 Blk 2 of Wildwood Subdivision Vacant lot off North Fork Rd AR: Acreage Residential	RMV: \$30,620 Min Bid: \$22,965



R55458 – 21845 Ferry Rd SE, Stayton Photo 1 of 7





R55458 – 21845 Ferry Rd SE, Stayton Photo 2 of 7





R55458 – 21845 Ferry Rd SE, Stayton Photo 3 of 7





R55458 – 21845 Ferry Rd SE, Stayton Photo 4 of 7





R55458 – 21845 Ferry Rd SE, Stayton Photo 5 of 7





## R55458 – 21845 Ferry Rd SE, Stayton Photo 6 of 7





R55458 – 21845 Ferry Rd SE, Stayton Photo 7 of 7



Back to Top





R15557 – 750 N Pershing St, Mt. Angel Photo 1 of 23





R15557 – 750 N Pershing St, Mt. Angel Photo 2 of 23





R15557 – 750 N Pershing St, Mt. Angel Photo 3 of 23





R15557 – 750 N Pershing St, Mt. Angel Photo 4 of 23





R15557 – 750 N Pershing St, Mt. Angel Photo 5 of 23





R15557 – 750 N Pershing St, Mt. Angel Photo 6 of 23





R15557 – 750 N Pershing St, Mt. Angel Photo 7 of 23





R15557 – 750 N Pershing St, Mt. Angel Photo 8 of 23





R15557 – 750 N Pershing St, Mt. Angel Photo 9 of 23





R15557 – 750 N Pershing St, Mt. Angel Photo 10 of 23





R15557 – 750 N Pershing St, Mt. Angel Photo 11 of 23





R15557 – 750 N Pershing St, Mt. Angel Photo 12 of 23






R15557 – 750 N Pershing St, Mt. Angel Photo 13 of 23





## R15557 – 750 N Pershing St, Mt. Angel Photo 14 of 23





R15557 – 750 N Pershing St, Mt. Angel Photo 15 of 23





## R15557 – 750 N Pershing St, Mt. Angel Photo 16 of 23





R15557 – 750 N Pershing St, Mt. Angel Photo 17 of 23





R15557 – 750 N Pershing St, Mt. Angel Photo 18 of 23





R15557 – 750 N Pershing St, Mt. Angel Photo 19 of 23





R15557 – 750 N Pershing St, Mt. Angel Photo 20 of 23





R15557 – 750 N Pershing St, Mt. Angel Photo 21 of 23





R15557 – 750 N Pershing St, Mt. Angel Photo 22 of 23





R15557 – 750 N Pershing St, Mt. Angel Photo 23 of 23



Back to Top





R87742 – 280 Pine St NE, Salem Photo 1 of 11





R87742 – 280 Pine St NE, Salem Photo 2 of 11





R87742 – 280 Pine St NE, Salem Photo 3 of 11





R87742 – 280 Pine St NE, Salem Photo 4 of 11





R87742 – 280 Pine St NE, Salem Photo 5 of 11





R87742 – 280 Pine St NE, Salem Photo 6 of 11





R87742 – 280 Pine St NE, Salem Photo 7 of 11





R87742 – 280 Pine St NE, Salem Photo 8 of 11





R87742 – 280 Pine St NE, Salem Photo 9 of 11





R87742 – 280 Pine St NE, Salem Photo 10 of 11





R87742 – 280 Pine St NE, Salem Photo 11 of 11



Back to Top





R87743 – 2255 Commercial St NE, Salem Photo 1 of 9



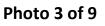


R87743 – 2255 Commercial St NE, Salem Photo 2 of 9





# R87743 – 2255 Commercial St NE, Salem







## R87743 – 2255 Commercial St NE, Salem Photo 4 of 9





## R87743 – 2255 Commercial St NE, Salem Photo 5 of 9





# R87743 – 2255 Commercial St NE, Salem Photo 6 of 9





# R87743 – 2255 Commercial St NE, Salem Photo 7 of 9





# R87743 – 2255 Commercial St NE, Salem Photo 8 of 9





# R87743 – 2255 Commercial St NE, Salem Photo 9 of 9



Back to Top





R13425 – 1288 E Lincoln St, Woodburn Photo 1 of 6





R13425 – 1288 E Lincoln St, Woodburn Photo 2 of 6






## R13425 – 1288 E Lincoln St, Woodburn Photo 3 of 6





# R13425 – 1288 E Lincoln St, Woodburn Photo 4 of 6





## R13425 – 1288 E Lincoln St, Woodburn Photo 5 of 6





R13425 – 1288 E Lincoln St, Woodburn Photo 6 of 6

WOODBURN POLICE DEPARTMENT **1060 MT. HOOD AVENUE** WOODBURN, OREGON 97071 (503) 982-2345 **OFFICER NOTES:** WARNING This vehicle may be impounded if it is not removed within 72 hours. DATE & TIME: CASE # 1903 LICENSE # MAKE Cam BADGE #: OFFICE ermon.

**Back to Top** 





R64328 – Lot 3 Blk 1 of Wildwood Subdivision

Photo 1 of 6





R64328 – Lot 3 Blk 1 of Wildwood Subdivision Photo 2 of 6





R64328 – Lot 3 Blk 1 of Wildwood Subdivision Photo 3 of 6





R64328 – Lot 3 Blk 1 of Wildwood Subdivision Photo 4 of 6





R64328 – Lot 3 Blk 1 of Wildwood Subdivision

Photo 5 of 6





R64328 – Lot 3 Blk 1 of Wildwood Subdivision

Photo 6 of 6




Back to Top





R64339 – Lot 3 Blk 2 of Wildwood Subdivision Photo 1 of 6





R64339 – Lot 3 Blk 2 of Wildwood Subdivision Photo 2 of 6





R64339 – Lot 3 Blk 2 of Wildwood Subdivision Photo 3 of 6





R64339 – Lot 3 Blk 2 of Wildwood Subdivision Photo 4 of 6





R64339 – Lot 3 Blk 2 of Wildwood Subdivision Photo 5 of 6





R64339 – Lot 3 Blk 2 of Wildwood Subdivision Photo 6 of 6



Back to Top

